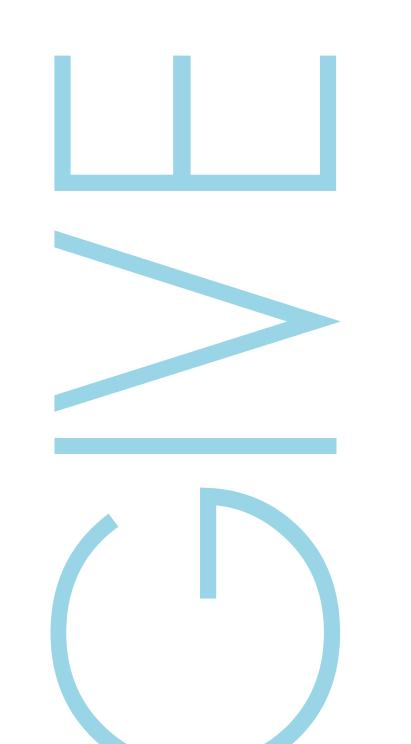


C H D O CLIVAR & Carbon Hydrographic Data Office

Online data repository where you can give and get quality hydrographic data and cruise metadata.



Easy to contribute.

Submit files directly to the site.

No jumping through hoops.



Find data with keyword search, advanced search, geographic region search, or

browse lists.



Working together.



DIMES









All CCHDO holdings are archived at U.S. -NODC.


Submit data through a single-page form where you can add multiple files simultaneously. Only enter metadata once.

Submitted public files are put online "as received" and are immediately available for dissemination online.






Find cruises by drawing a box, circle or polygon, or search by latitude and longitude.



CCHDO is proud to be the acting data center for the GO-SHIP international program.





Andrew Shen







David Muus

Susan Piercy